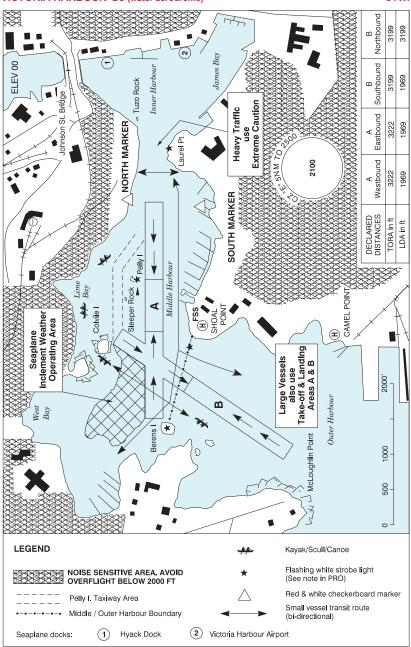


# CANADA FLIGHT SUPPLEMENT / GPH 205 Effective 0901Z 17 June 2021 to 0901Z 12 August 2021

B1188 AERODROME/FACILITY DIRECTORY



сумн





### CANADA FLIGHT SUPPLEMENT / GPH 205

Effective 0901Z 17 June 2021 to 0901Z 12 August 2021

#### AERODROME/FACILITY DIRECTORY B1189

	VICTORIA H	ARBOUR BC (water aerodrome) (Cont'd) CYWI
	REF	N48 25 22 W123 23 15 Adj S 17°E (2012) UTC-8(7) Elev 00' VTA A5004
	OPR	TC 250-363-3578 or 250-380-8177 Cert PPR (see restriction 1 in PRO)
	PF	C-1,2,3,4,5,6
	CUST	AOE/15 888-226-7277
I	FLT PLN FIC WX	Kamloops 866-WXBRIEF (Toll free within Canada) or 866-541-4101 (Toll free withir Canada & USA) METAR 14-05Z‡ O/T LWIS TAF 15-05Z‡, issue times: 1515, 18, 00Z (DT 1415, 21Z)
	SERVICES S	For svcs use Victoria aprt seaplane base 14NM N. 5
	A/D DATA	Tidal range 8', current 2 kt.           Tkof & Ldg Area A: Brg 073°/253°         3222x197         Thld displ 1253' both ends.           Tkof & Ldg Area B: Brg 017°/197°         3199x197         Thld displ 1230' N end.
	COMM RADIO RCO ATIS MF/ATF	Harbour rdo 122.2 (V) 1345-0530Z‡ (emerg only 250-953-1500) Pacific rdo 125.85 (FISE) 120.0 1-877-517-2847 14-05Z‡ Harbour rdo 1345-0530Z‡ O/T tfc 122.2 5NM 2500 ASL (CAR 602.98)
	NAV NDB VOR/DME	VICTORIA YJ 200 (M) N48 38 39 W123 23 58 VICTORIA YYJ 113.7 Ch 84 N48 43 37 W123 29 04 (1997')



## CANADA FLIGHT SUPPLEMENT / GPH 205 Effective 0901Z 17 June 2021 to 0901Z 12 August 2021

B1190 AERODROME/FACILITY DIRECTORY

## VICTORIA HARBOUR BC (water aerodrome) (Cont'd)

	ANDOUR BC (water aerodrome) (Cont d)	CTWH
PRO	GENERAL: (Refer to VTPC and Aerodrome Sketch)	
	All of the following procedures limitations, and restrictions comp components of the Port of Victoria Traffic Scheme (PVTS). All operate with reference to the marine components of the PVTS. O noise abatement are found in procedure items 2, 3, 4, 6 and 7 and	I surface vessels Considerations for in restriction 4.
	<ol> <li>All arr/dep will be via the harbour entrance or the Gorge as de Aircraft call rdo 122.2 at 10NM out (fr the N report at Mount Dou alt &amp; intentions. Report on base leg for the harbour at Beacon Ldg westbound, report over the Admirals. FSS will activate the mariners of arr/dep acft.</li> </ol>	g), advs acft type, Hill or Dock Yard.
	<ol> <li>No acft shall overfly the city of Victoria at alt below 2000' exc in &amp; Idg.</li> </ol>	transition for tkof
	<ol> <li>Acft arr/dep via the Shoreline Route shall remain a horizontal d 2000' off shore.</li> </ol>	istance of at least
	<ol> <li>Tkofs shall <u>commence</u> at the threshold of Tkof &amp; Ldg Areas A and load conds permitting, <u>pilots are to use Area B southbour</u> tkof area. Pilots should operate landing/pulsating lgts immediated</li> </ol>	nd as the primary
	<ol> <li>During strong south-easterly winds, south-eastbound tkofs are the Inclement Weather Operating Area. Commence tkof in Wes west of the Small Vessel Transit Route at Shoal Point. (See CA</li> </ol>	st Bay and remain
	<ol> <li>Wind, water &amp; load conds permitting, pilots are encouraged to la Area B or eastbound in Area A &amp; plan ldg to avoid the use of re</li> </ol>	
	<ol> <li>Acft ldg in Area A westbound, cross Johnston St. Bridge at 50 commensurate with safety, remain east of Tuzo Rock crossing Point and Songhees Point on final at the highest possible altit descent and landing.</li> </ol>	g between Laurel
	<ol> <li>a) Taxiing acft are vessels and must comply with both the Regulations and 'Right of Way-Aircraft Manoeuvring on Water' b) Taxiing acft should leave the tkof &amp; ldg areas if required to a other acft or large vessels.</li> </ol>	. CAR 602.20.
	9. For Hyack Dock space: GVHA 250-383-8300	
	RESTRICTIONS:	
	<ol> <li>Pursuant to CAR 602.96(3)(d), <u>PPR rqd from Harbour Airport N</u> 250-363-3578, 250-380-8177.</li> </ol>	<u>Manager</u>
	<ol> <li>Pursuant to CAR 602.96(3)(d), <u>step taxiing not auth. Inner/Mic</u> taxi speed 5 kt. Outer Harbour max taxi speed 7 kt.</li> </ol>	idle Harbour max
	<ol> <li>Pursuant to CAR 602.96(3)(d), <u>acft shall maintain a distance</u> (<u>165'</u>) from surface vessels during tkof or ldg. For the purpose take off means "from the start of the take off slide to an altitu landing means "descent from an altitude of 150' ASL to touch step".</li> </ol>	e of this restriction ude of 150' ASL",
	<ol> <li>Pursuant to CAR 602.96(3)(d), <u>unless otherwise authorized by</u> no floatplane tkofs or Idgs before 0700 lcl.</li> </ol>	Airport Manager,
	<ol> <li>Pursuant to CAR 602.96(3)(d), Twy area not auth when tide is of the white horizontal tide markers (located on base of Pelly I. marine lights).</li> </ol>	
	6. Pursuant to CAR 602.96(3)(d), westbound tkofs and landings in	
	<ol> <li>shall not commence until west of a line joining the N and S mail</li> <li>Pursuant to CAR 602.96(3)(d), <u>eastbound landings in tkof &amp; ld</u> completed and acft at or below 5 kt before crossing east of a line</li> </ol>	lg area A shall be
	<u>S markers.</u> 8. Pursuant to CAR 602.96(3)(d), no Ab Initio or acft training	

CANADA FLIGHT SUPPLEMENT / GPH 205

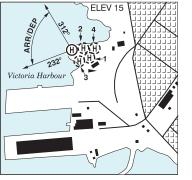
Effective 0901Z 17 June 2021 to 0901Z 12 August 2021

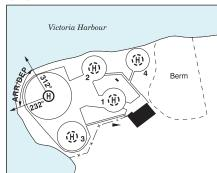
### AERODROME/FACILITY DIRECTORY B1191

VICTORIA H	ARBOUR BC (water aerodrome) (Cont'd) CYW
PRO (Cont'd)	ATS REQUIREMENTS: All VFR acft arriving, departing or transiting the Vancouver or Victoria Tower Class or D airspace require a transponder code. - All acft departing Vancouver or Victoria Intl (including Water Aerodrome) call Kamloops FIC at 866-541-4101 or PAC RDO 125.85 for code assignment at least 3 min prior to flight or file a VFR Flight Plan/Flight Itinerary. - All acft arriving Vancouver, Victoria Intl (including Water Aerodrome) or transiting Vancouver or Victoria Control Zones obtain a code from one of the following ATS units: Vancouver Harbour, Nanaimo, Victoria Harbour, Boundary Bay, Langley, Abbotsford or Pitt Meadows or call Kamloops FIC at 866-541-4101 or PAC RDO 125.85. -All acft arriving Victoria Intl from a non NAV CANADA site call Kamloops FIC 866-541-4101 or PAC RDO 125.85 for code assignment at least 30 minutes prior flight or file a VFR Flight Plan/ Flight Itinerary.
CAUTION	Extv heli activity vic of Camel Point. Helicopter/floatplane IFR approaches S of Beacon Hill. Extv marine tfc including ferries, barges, water taxis, pleasure craft & kayaks. Shallow areas may restrict use of the "seaplane inclement weather operatic area", pilots should consult tide tables to ensure that a min depth of 1.8 meters of water is avbl prior to using this area. Bldg spire 274 ASL 0.6NM E of area A. Industri area N of Johnson St bridge, crane activity ocsl to hgt of bridge.

VICTORIA HARBOUR (CAMEL POINT) BC (Heli)

CBF7





N48 25 05 W123 23 17 Adj 17°E (2013) UTC-8(7) Elev 15' VTA A5004 CAP
Pacific Heliport Services 250-386-7676 Cert Ldg fees PPR (see Restriction 1 in PRO).
A-1 C-2,3,4,5,6
Kamloops 866-WXBRIEF (Toll free within Canada) or 866-541-4101 (Toll free within Canada & USA)
Vancouver IFR 604-586-4590/4591 or 800-668-1333; IFR tng fits PPR ctc 604-586-4592 or 800-668-1333.
1430-0330Z‡ Mon-Fri, 1500-0215Z‡ Sat-Sun & hol(s) exc clsd Dec 25 & Jan 1 JA (PPR & Emerg only); ctc opr
4 PPR

